

80 ACRES IN TURNER COUNTY HOME – TILLABLE - PASTURE AT AUCTION

As dad has moved off the farm, we will offer the following land at public auction located at the Wieman Auction Facility at Marion, SD on:

FRIDAY APRIL 21ST 10:30 AM

Property Location: From Parker, SD go 5 miles north on SD 19; 1 mile east on 270th St; & 3/8 mile south on 455th Ave. Property is located on the east side of the road.

LEGAL: S2 NW4 in 22-100-53, Turner County, SD. - 80 Acres – Brothersfield Township

- The FSA reports 41.55 acres tillable with a powerful soil rating of 86.9 and the balance of the land utilized as an improved acreage site and pasture.
- If you are looking for a great acreage site with a mix of good tillable, pasture, and trees This is the one!
- Improvements include an older 3-bedroom 1.5 story home, detached 24 x 26 garage, 24 x 34 storage shed, 2 older barns, & 4 older grain bins.
- New underground electrical service in 2022 into the property along with TM rural water!
- Driving down the driveway into the acreage, you with be drawn in by all the mature trees and a secluded setting with beautiful panoramic views. Update the existing home or bring your new house plans for that perfect spot you have always dreamed about!
- A perfect property for a beginning grain/livestock producer, avid outdoorsman, and nature lovers. You will have a hard time finding another tract quite like this one!
- 2022 RE taxes payable in 2023 are \$2,882.06 Property in the Parker School District 60-4

TERMS: Cash Sale with a 10% non-refundable down payment on sale day and the balance on or before June 30, 2023. A warranty deed will be provided. Title insurance will be utilized with the cost of Owner's Policy split 50/50 between buyer and seller. On sale day, the new buyer will receive immediate possession of the 41.55 acres of tillable land for the 2023 crop year. Seller will retain possession of the farmyard and pastureland until closing. Wieman Auction will conduct a farm machinery and personal property auction in the farmyard once the weather cooperates this spring! Buyer will receive full possession of the property once the machinery auction has been conducted and we successfully close on the property. Seller will pay all 2022 RE taxes due in 2023. Buyer will be responsible for all 2023 taxes due in 2024. The home has been lived in and heat has always been on but the house is starting to need updating and repairs. Property will be sold in As-Is condition as all the buildings on this property need some TLC. Closing to be held at Gary Ward Law Office with closing fee split 50/50 between the buyer and seller. Sold subject to confirmation of the owner and any easement of record. Wieman Land & Auction Co., Inc. is representing the seller in this transaction.

For an information packet, go to www.wiemanauction.com or call Wieman Land & Auction at 800-251-3111 if you would like us to mail you a color brochure. We invite you to check out this great parcel at your convenience. With excessive snow this winter, make sure to plan accordingly, when inspecting the property. We may not be there to plow the snow immediately after the next snowstorm! Please feel free to call the auctioneers with any questions or for a personal showing of the property.

NOTE: Auction will be held at the Wieman Auction Facility near Marion, SD. Come prepared to buy!

RICHARD & SHARI JUSTICE – OWNERS

Wieman Land & Auction Co., Inc. Marion SD 800-251-3111 Auctioneers/RE Brokers www.wiemanauction.com Gary Ward Closing Attorney Viborg, SD 605-326-5282



Turner County, South Dakota



Common Land Unit

Non-Cropland Cropland

2022 Program Year Map Created February 09, 2022

Farm 4191

Wetland Determination Identifiers

Restricted Use

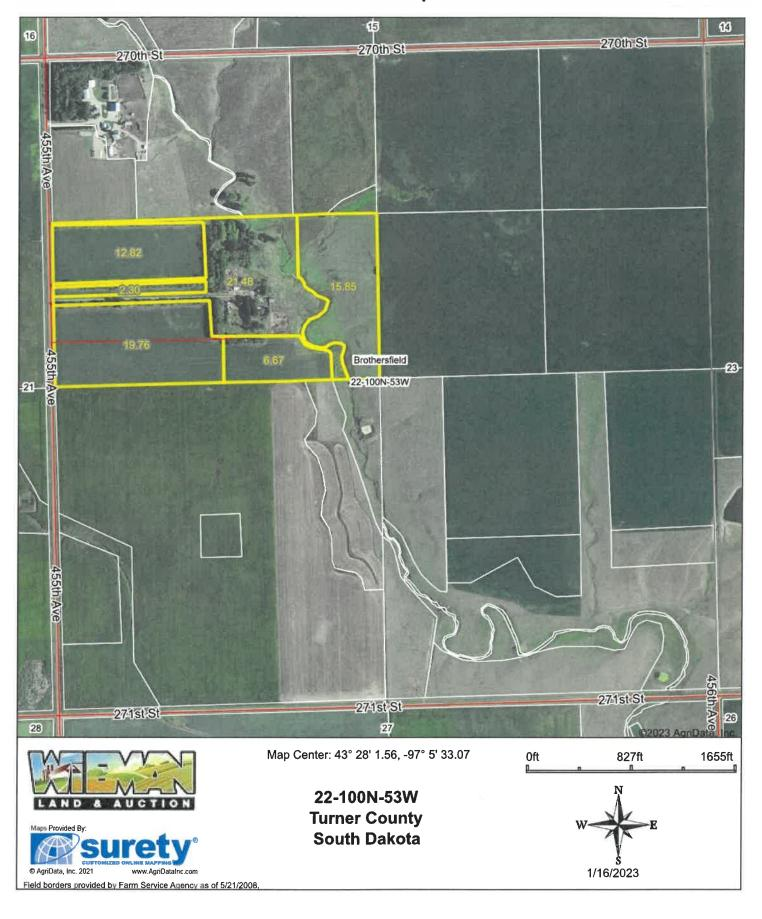
Limited Restrictions

Exempt from Conservation Compliance Provisions

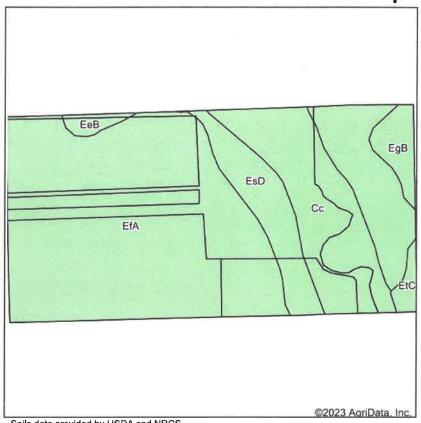
22-100N-53W-Turner

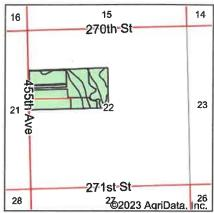
United States Department of Agriculture (USDA) Farm Service Agency (FSA) maps are for FSA Program administration only. This map does not represent a legal survey or reflect actual ownership; rather it depicts the information provided directly from the producer and/or National Agricultural Imagery Program (NAIP) imagery. The producer accepts the data 'as is' and assumes all risks associated with its use. USDA-FSA assumes no responsibility for actual or consequential damage incurred as a result of any user's reliance on this data outside FSA Programs. Wetland identifiers do not represent the size, shape, or specific determination of the area. Refer to your original determination (CPA-026 and attached maps) for exact boundaries and determinations or contact USDA Natural Resources Conservation Service (NRCS).

Aerial Map



Soils Map





State: South Dakota

County: **Turner**

Location: 22-100N-53W Township: Brothersfield

Acres: 78.88 Date: 1/16/2023





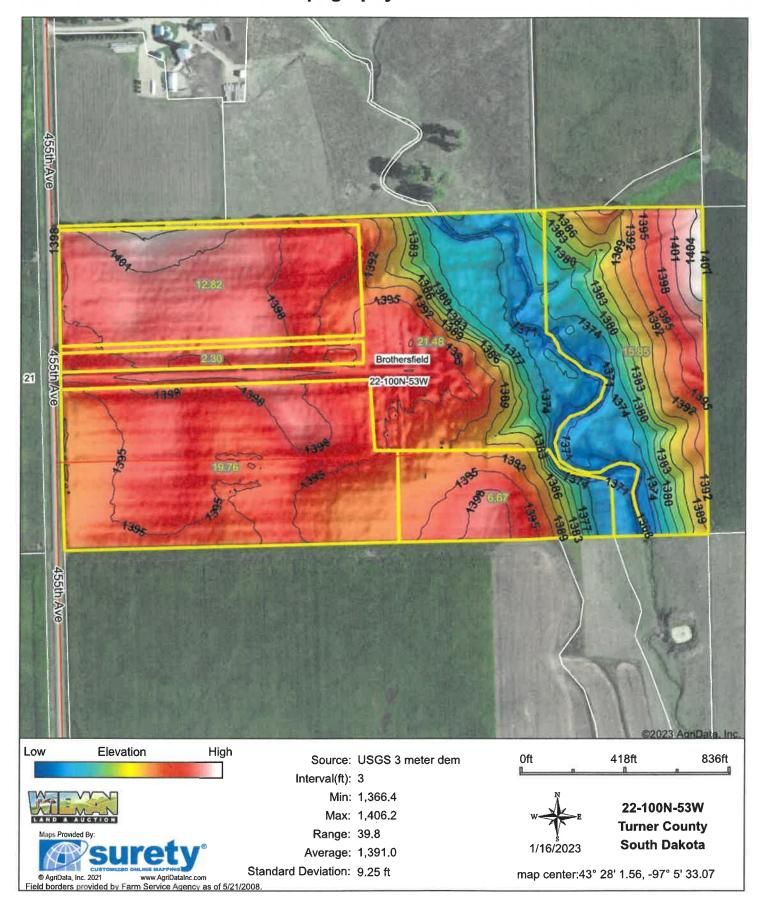


Soils data provided by USDA and NRCS.

| Area | Symbol: SD125, Soil Area Version: 24 | | | | |
|------|--|-------|------------------|------------------|--------------------|
| Code | Soil Description | Acres | Percent of field | Non-Irr Class *c | Productivity Index |
| EfA | Egan-Trent silty clay loams, 0 to 2 percent slopes | 45.30 | 57.4% | ls | 92 |
| EsD | Ethan-Betts loams, 9 to 15 percent slopes | 14.96 | 19.0% | Vle | 30 |
| Сс | Bon loam, channeled, 0 to 2 percent slopes, frequently flooded | 14.12 | 17.9% | VIw | 34 |
| EgB | Egan-Wentworth complex, 2 to 6 percent slopes | 2.53 | 3.2% | lle | 84 |
| EtC | Ethan-Egan complex, 5 to 9 percent slopes | 1.01 | 1.3% | IVe | 61 |
| EeB | Egan-Ethan complex, 2 to 6 percent slopes | 0.96 | 1.2% | lle | 77 |
| | Weighted Average | | | | 69 |

^{*}c: Using Capabilities Class Dominant Condition Aggregation Method

Topography Hillshade



Certified Wetland Determination

Field Office: Parker FO Certified By: M. Miller


Legal Desc: S2 NW4 22-100-53

Agency: USDA-NRCS
Certified Date: 8/10/2012

Tract: 4188







SOUTH DAKOTA TURNER

Form: FSA-156EZ

See Page 2 for non-discriminatory Statements.

Farm Service Agency

United States Department of Agriculture

FARM: 4191

Prepared: 1/17/23 10:11 AM CST

Crop Year: 2023

Abbreviated 156 Farm Record

Operator Name

RICHARD HAROLD JUSTICE JR

CRP Contract Number(s)

None

Recon ID

None

Transferred From

None

ARCPLC G/I/F Eligibility

Eligible

| | | | | Farm Land | Data | | | | |
|-----------------------|-----------------------|---------------------------|----------|-----------|------|------------------|-----------|-------------------------|------------------------------|
| Farmland | Cropland | DCP Cropland | WBP | WRP | CRP | GRP | Sugarcane | Farm Status | Number Of Tracts |
| 78.88 | 41.55 | 41.55 | 0.00 | 0.00 | 0.00 | 0.00 | 0.00 | Active | 1 |
| State Conservation | Other Conservation | Effective DCP Cropland | Double (| Cropped | MPL | Acre Election | EWP | DCP Ag.Rel. Activity | Broken From Native Sod |
| 0.00 | 0.00 | 41.55 | 0. | 00 | 0.00 | | 0.00 | 0.00 | 0.00 |

Crop Election Choice

| ARC Individual | ARC County | Price Loss Coverage |
|----------------|------------|---------------------|
| None | SOYBN | CORN |

DCP Crop Data

| Crop Name | Base Acres | CCC-505 CRP Reduction Acres | PLC Yield | HIP |
|-----------|------------|-----------------------------|-----------|-----|
| Corn | 11.20 | 0.00 | 69 | |
| Soybeans | 30.30 | 0.00 | 36 | 0 |

TOTAL

41.50

0.00

NOTES

Tract Number

4188

Description

SNW 22 100 53

FSA Physical Location :

SOUTH DAKOTA/TURNER

ANSI Physical Location :

SOUTH DAKOTA/TURNER

BIA Unit Range Number:

HEL Status

NHEL: No agricultural commodity planted on undetermined fields

Wetland Status

Tract contains a wetland or farmed wetland

WL Violations

None

Owners

RICHARD HAROLD JUSTICE JR

Other Producers

None

| | - | _ | |
|----------|--------------|---|------|
| Recon II | ס | : | None |
| | | | |

Tract Land Data Farm Land **DCP Cropland** Cropland WBP WRP **CRP GRP** Sugarcane 78.88 41.55 41.55 0.00 0.00 0.00 0.00 0.00 Other DCP Ag. Rel State Conservation **Broken From** Effective DCP Cropland | Double Cropped MPL **EWP** Conservation Activity **Native Sod** 0.00 0.00 41.55 0.00 0.00 0.00 0.00 0.00

DCP Crop Data

| Crop Name | Base Acres | CCC-505 CRP Reduction Acres | PLC Yield |
|-----------|------------|--------------------------------|-----------|
| Corn | 11,20 | 0.00 | 69 |

SOUTH DAKOTA TURNER

Form: FSA-156EZ

United States Department of Agriculture Farm Service Agency

FARM: 4191

Prepared: 1/17/23 10:11 AM CST

Crop Year: 2023

Abbreviated 156 Farm Record

| Tract 4188 Continued | | | | | | |
|----------------------|-------|------|----|--|--|--|
| Soybeans | 30.30 | 0.00 | 36 | | | |
| TOTAL | 41.50 | 0.00 | | | | |

NOTES

In accordance with Federal civil rights law and U.S. Department of Agriculture (USDA) civil rights regulations and policies, the USDA, its Agencies, offices, and employees, and institutions participating in or administering USDA programs are prohibited from discriminating based on race, color, national origin, religion, sex, gender identity (including gender expression), sexual orientation, disability, age, marital status, family/parental status, income derived from a public assistance program, political beliefs, or reprisal or retaliation for prior civil rights activity, in any program or activity conducted or funded by USDA (not all bases apply to all programs). Remedies and complaint filing deadlines vary by program or incident.

Persons with disabilities who require alternative means of communication for program information (e.g., Braille, large print, audiotape, American Sign Language, etc.) should contact the responsible Agency or USDA's TARGET Center at (202) 720-2600 (voice and TTY) or contact USDA through the Federal Relay Service at (800) 877-8339. Additionally, program information may be made available in languages other than English.

To file a program discrimination complaint, complete the USDA Program Discrimination Complaint Form, AD-3027, found online at http://www.ascr.usda.gov/complaint_filing_cust.html and at any USDA office or write a letter addressed to USDA and provide in the letter all of the information requested in the form. To request a copy of the complaint form, call (866) 632-9992. Submit your completed form or letter to USDA by: (1) mail: U.S. Department of Agriculture Office of the Assistant Secretary for Civil Rights 1400 Independence Avenue, SW Washington, D.C. 20250-9410; (2) fax: (202) 690-7442; or (3) e-mail: program.inlake@usda.gov, USDA is an equal opportunity provider, employer, and lender.









80 ACRES TURNER COUNTY LAND

